

# **Geraldton Regional Art Management Committee Meeting Minutes**

Meeting Name	Geraldton Regional Art Management Committee (GRAMC)	Meeting No.	D-20-148048
Meeting Date	Tuesday 8 December 2020		
Meeting Time	3:00pm – 4:00pm		
Meeting Location	City of Greater Geraldton Committee Meeting Room		
Attendees	Cr. Tarleah Thomas TT (Chair) – Skyping from Mullewa	By Invitation	Tom Mwangi, Midwest Multicultural Association
	Cr. Jennifer Critch (JC) Skyping from Mullewa Cr. Steve Douglas SD (Deputy Chair) Cr. Sally Elphick SE Trudi Cornish TC Phil Melling PM Sari Jacobsen SJ Jaye Allan JA Susan Smith SS Lydia Young LY Shauni Norman (Minutes)		Howard Gray, Batavia Cost Maritime Association
			Gary Simmons, Batavia Cost Maritime Association Steve Greeve, Water Corporation Veronique Thomas, Water Corporation
		Apologies	Marina Baker (MB) Marnie Facchini (MF) Marianne Penberthy (MP) Michael Reymond (MR) Roni Jones (RJ)
		Distribution	As Listed

#### 1. Welcome and Apologies

The Deputy Chair welcomed the members and apologies noted from MB, JC, MF, MP, MR, RJ

#### 3.05pm-3.15pm - Big Red Heart Foreshore Proposal Midwest Multicultural Association (MMA)

See attached presentation for full details.

SD advised the members that this has been presented to Council Concept Forum and was referred back onto the Committee for comment first.

SJ suggested MMA should refer their concept to Public Art Strategy.

**Committee Recommendation:** There was in-principle support for the concept which would be enhanced if MMA aligned their proposal with the Public Art Strategy, considered alternative locations, and offered something unique by a local artist.

**CARRIED** 

**ACTION:** TC to provide feedback to the MMA regarding the Committee's Recommendation.

3.15pm - 3.25pm - Splash of Colour Batavia Coast Maritime Heritage Association (BCMHA) - Howard Gray, Gary Simmons.

See attachment provided for full details.

Seeking Committee assistance in support of the "Scroll" structure around the pump station in Batavia Park to tie the History element of the Park together.

#### 3.25-3.35pm - Splash of Colour Water Corporation - Steve Greeve and Veronique Thomas

See attachment provided for full details.

Water Corporation is proposing painting a mural as a part of the "Splash of Colour" project on the pump station in Batavia Park.

SD advised that Batavia Park has a master plan managed by Batavia Cost Maritime Heritage Association which is supported in principle by Council.

**Committee Recommendation:** Water Corporation to meet with the BCMHA to discuss their proposals and present a revised plan back to the Committee, before a formal recommendation can be made on the Art Work.

CARRIED

**ACTION:** TC and PM to assist in arranging a meeting between BCMHA and Water Corporation representatives.

**ACTION:** TC to revise the Partnership Agreement with Water Corp for the "Splash of Colour Project" now the area for the mural has changed.

Suggestion was made, that as an option, to have the Water Corp mural painted to include the history that BCMHA are trying to capture and once the planning for the "scroll" is complete it could be installed over the top as the life span of the mural is only five (5) years.

**NOTED:** The compound is the property of Western Power. Only the below ground tanks and pumps are Water Corps, noting they need to have ready access to their infrastructure at any time.

**ACTION:** TC and PM to contact Western Power to ensure they are aware of both proposals.

#### 2. Previous Minutes and Action Log

#### 2.1 Confirmation of Minutes

Committee Recommendation: MOVED: SS SECONDED: SE

RECOMMEND that the minutes of the Geraldton Regional Art Management Committee held on the 08 September 2020 as previously circulated, be adopted as a true and correct record of proceedings.

**CARRIED** 

#### 2.2 Action Log

ACTION: 01 Complete

ACTION: 05/09 TC to follow up and set meeting.

**ACTION: 07 Ongoing** 

**ACTION: 10 Complete** 

Meeting at Yamaji Art to be left as ongoing.

#### 3. Agenda Items

3.1 Update - Entry Fence, Fourth Street Federation Park, Wonthella – Wonthella Progress Association (SE)

Design has not been completed but still progressing. SE will e-mail a copy to the Committee members once finalised.

NOTED: Mural will be completed by the end of February 2021

3.2 Art Gallery/Geraldton Visitor Centre Co-location – Value of advice from GRAMC (SJ)

**NOTED:** The co-location happened without any prior information being brought to the Committee for discussion about the potential impact on the Gallery, furthermore requesting what role the advisory committee could have had and seeking clarity on the committee's role in these situations.

**Committee Recommendation:** Any future proposals that impact the Gallery or Public Art aspects are to firstly be referred to the Committee for comment and suggestion.

**CARRIED** 

**NOTED:** The co-location had more of an impact on the Visitor Centre and budget rather than the Art Gallery itself.

3.3 Update - Public Art Strategy (TC)

The Public Art Strategy 2020-2025 was presented to the 24 November 2020 Council. Council resolved that the Strategy be adopted as a draft for the purpose of public advertising and the draft has now been released for comment, closing on the 15 January 2021.

3.4 Redevelopment of Geraldton Regional Hospital, Art Component (TC)

WA Community Health Service (WACHS) released their public art component on 23 October for external 3D works and internal 2D murals which closed on 22 November. Received 8 submissions for external works and 9 for internal works. The shortlisted artists present their concepts to WACHS on 9 December 2020, with agreements to be signed on 15 January 2021.

#### 4. General Business

4.1 Report from Coordinator Gallery and Public Art (LY)

See attached report for full details.

Highlights from report:

November: Total Door Count: 2347 and Art Gallery Visitors: 798

The Gallery with be closed in February 2021 for grant-funded renovations.

The relocation of the Visitor Centre on 15 September to the Art Gallery is complete with all staffing at GRAG now in place. We are going well, with positive feedback from the visitors and increased attendance numbers to the Art Gallery.

4.4 Report from Community and Pubic Arts Officer (MF)

See attached report for full details.

Post Office Lane Light Box will be William Upchurch "Dogs of the Foreshore"

Art in the Park, School Holiday Mural at Glendenning Park with Phil Doncon.

Bollard Art works will be revitalised with a new theme of "Midwest Life".

Update of the Public Art inventory from 2004 to 2020 has begun.

Indian Ocean Triennial Textile date being discussed for October 2021, workshops will build to an exhibition.

**NOTED:** Some of the Public Art Work along Cathedral Avenue will be effected by the Revitalisation works. Further information will be emailed to the Committee for feedback when it becomes available.

#### 5. Next Meeting Date

The next meeting is set for 09 March 2021 at 3:00pm with the location to be confirmed closer to the date.

#### 6. Close

There being no further business the meeting closed at 4:36pm.



#### **Project Summary**

#### Post Office Lane Lightbox Gallery Exhibition

William Upchurch "Dogs of the Foreshore"

Exhibiting in the Lightbox Gallery 10 December 2020 – 11 February 2021

"The convenience of smart phones is that we can whip them out to capture a moment. This series of dog portraits are from spontaneous encounters along Geraldton's foreshore, captured and drawn on my smart phone."



\_\_\_\_\_\_

#### Art in the Park - School Holiday Mural

Run by local artist Phil Doncon, the Glendenning Park water tank mural will be going ahead on Thursday 21 January and Friday 22 January from 10am – 12 noon as part of the **Summer School Holiday Program**.

Registrations for the program will be through Eventbrite and will go live at the end of December.

#### **Bollards Art**

Revisit the original bollard art around town (installed in 2016). We have received feedback for some time now how faded the bollards are looking. Project would be based on the 2016 model. 2016 theme was Maritime/Marine and new theme to be decided.

#### **Public Art Inventory**

Reviewing the existing Public Art across the City. Records finish as 2004, so time will be allocated to updating photos of the items on the list and reporting on the condition of the existing artwork on the spreadsheet. Stage two will be to focus on adding current artworks and getting the inventory up to date.

#### **GERALDTON REGIONAL ART GALLERY**

#### **CO-ORDINATOR'S REPORT**

Marina Baker

September - December 2020

#### Staff

Coordinator Gallery & Public Art Marina Baker

Gallery Officer Cam Starcevich

Community & Public Art Officer p/t Marnie Facchini

Community & Public Art Officer p/t Lydia Young

Business & Visitor Experience Officer Jenny Bunter

Visitor Experience Officer Melanie Marschke

6 Gallery VC Casuals

3 Volunteers

#### Attendance

-7 December Total Door Count = 452

Art Gallery Visitors = 196

November Total Door Count = 2347

Art Gallery Visitors = 798

October Total Door Count = 2738

Art Gallery Visitors = 1178

September Art Gallery Visitors = 994

#### **Visitor Centre Relocation**

The relocation of the Visitor Centre on 15 September to the Art Gallery is complete with all staffing at GRAG now in place. We are going well, with positive feedback from the visitors and increased attendance numbers to the Art Gallery. The last furniture items, for shop and pamphlet displays, have been commissioned and will be in place in the New Year.

#### **Art Gallery**

Exhibitions - Current

Opening: 20 November

Dates: 20 Nov – 12 Dec 2020

#### Shaun Tan Rules of Summer

First Floor

Rules of Summer features a set of original paintings from Shaun Tan made for the picture book of the same title. The exhibition explores the friendship of two young boys as it is challenged by many difficult and irrational situations, each one a metaphor for familiar childhood experiences.

The *Rules of Summer* touring exhibition is a unique collection of rarely seen original works from Shaun Tan, including working drawings and artist's notes from this dynamic and enchanting series. An ART ON THE MOVE Touring Exhibition.

#### Geraldton Secondary Schools Genesis 2020 Ground Floor Curated by GRAG

Genesis 2020 is your yearly survey of the best and brightest Visual Art students in Geraldton. Featuring artworks from Geraldton Secondary Students, the Geraldton Regional Art Gallery is proud to celebrate the vibrancy of young emerging artists in our community.

#### **Dane Yates** *I'm Still Here* Theatrette

I'm Still Here is an audio-visual, biographical work arranged and produced by Dane Yates, musician, composer and nephew of Geraldton resident Clare Lynch. In this semi-automatic, collaborative composition with Dane, Clare reflects on key moments in her life, while initiating a dialogue around the lived experience of Alzheimer's disease and disability.

**Opening Music** by 15 year old Shenay Bliglaut and Nagle Catholic School girl group 5<sup>th</sup> Beat

Non-alcoholic refreshments by LDAG Kate McConkey & Local Drug Action Group

Exhibitions – Upcoming

Opening: 18 December Both Floors

#### Australian War Memorial For Country, For Nation

The first Memorial exhibition dedicated exclusively to exploring Aboriginal and Torres Strait Islander stories of military service opens on Friday 18 December 2020 at GRAG. The exhibition houses 48 works of art by more than 30 artists. Six artists from across Australia were also commissioned by the Memorial to create works especially for the exhibition.

Aboriginal and Torres Strait Islander peoples have a long standing tradition of fighting for Country, and continue to serve with honour among our military forces. They have also worked in ancillary, industry, and other home-front activities, and their communities have been thrust into the front line

of theatres of war. The touring exhibition For Country, for Nation highlights these stories and explores themes of remembrance and tradition through family histories, objects, art, and photographs from across Australia, drawing inspiration from cultural traditions and symbols of warrior's discipline, knowledge, leadership, and skill.

For Country, for Nation is thematic in structure. Within each theme are stories of Aboriginal and Torres Strait Islander experience during wartime and peace.

#### **Exhibitions - Completed**

Opened: 2 October

Dates: 3 October – 12 November Both Floors

#### Arthur Boyd. Landscape of the Soul

Landscape of the Soul is Bundanon Trust's new three-year nationally touring exhibition exploring a lifetime of landscape paintings by renowned Australian artist Arthur Boyd. Curated by Barry Pearce the exhibition is drawn principally from Bundanon Trust's own collection of the artist's work.

The exhibition features up to 60 paintings, including a group of masterpieces borrowed from major state art museums, as well as 20 works on paper, letters, photographs and sketchbooks spanning almost half a century and featuring works from his adolescence through to his final years.

Arthur Boyd: Landscape of the Soul focuses on Boyd's diverse notions of landscape and traces one of the most celebrated careers in the history of Australian art through this lens. Presenting a number of never-before-seen works created by Boyd as a teenager, the exhibition offers the first in depth look at the artist's powerful early grasp of the landscape as a subject. Bookended by Boyd's youthful paintings of the Mornington Peninsula in the 1930s and the final phase of his career depicting the Shoalhaven area in southern New South Wales in the mid-1970s, Arthur Boyd: Landscape of the Soul considers not only the topographic landscape, but also the landscape Boyd carried within himself.

Opened: 21 August

Dates: 22 August – 26 September

#### **Preppers** Ground Floor

This exhibition considers the anxieties, paranoia, absurdities and hopes of many doomsday preppers as presented by 7 WA contemporary artists. Toured by Art On The Move.

**VOID** First Floor

A group of 14 contemporary Aboriginal artists consider space, time and the Australian landscape in Void. These themes are explored through drawings, sculptures, paintings and video works. Toured by M&GNSW.

Saturday 22 Aug - Floor Talk & Group Discussion led by Ron Bradfield jnr with Preppers artist Dan McCabe

#### **Exhibitions & Activities Program 2021**

See GRAG Exhibition Program

Closed for funded renovations February 2021

March-April Jo Darvall + Printmaking workshops – The Residency, Geraldton Project,

Rocks, GRAG

March Brad Rimmer Photography - Geraldton Project development & workshop

May-June TWMOT + Drew Pettifer – Discussion panel at The Wedge with Drew Pettifer

& maritime heritage reps

Visiting tutors & workshops at GRAG after the Muresk Fibres West Biennale

March-October IOCT + Olga Cironis Yamaji & Multicultural Project launching w Big Sky

Readers & Writers festival

Megan Evans & Georgina Criddle Project Development for 2022 GRAG

exhibition

## Element 4: A Perspective of Houtman - Houtman Tribute -

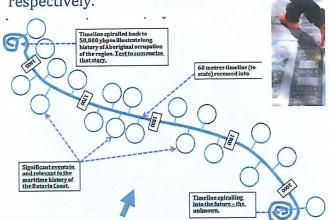
Frederick de Houtman is a significant figure in the history of the Batavia Coast as discoverer of the islands that now bear his name. He and his brother Cornelis played a prominent role in the early days of the VOC and in Dutch exploits in the East Indies; a monument exists for them in the Netherlands' city of Gourda. Frederick is also recognised as an astronomer, being the first to clearly designate the Southern Cross which now adorns the Australian flag.





# Element 1: A Perspective of Time - Pavement Timeline -

Inscribed into the existing NW-SE axial path denoting historic maritime events of local and national significance, incorporating dates, text and images. Its beginning and end points will be condensed spirals illustrating and acknowledging prior Aboriginal occupation of the Batavia coast and the unknown future respectively.



# Element 9: Scaled-down *Batavia*Shipwreck Footprint

A sketch of the Batavia wreck site (as produced by those who first dived on the wreck in 1963) scaled to ~50% and inscribed into the existing E-W axial path.



#### Element 5: Overview of the Batavia Story - Batavia Woodcuts Scroll -

Two metre high curved and retractable display panels telling the Batavia story (referencing the woodcuts from the 1647 'Ongeluckige voyagie van't schip Batavia') and the listing of 'Australian firsts' attributable to the Batavia shipwreck and aftermath installed on the north of the Water Corporation facility. The Water Corporation has no objection to this proposal.



The Dutch East India Company was the dominant trading company in the East Indies



During the long voyage Undermerchant Jeronimus



Cannon and goods were thrown overboard and



Jacobszoon to scout the islands that appeared as the day dawned



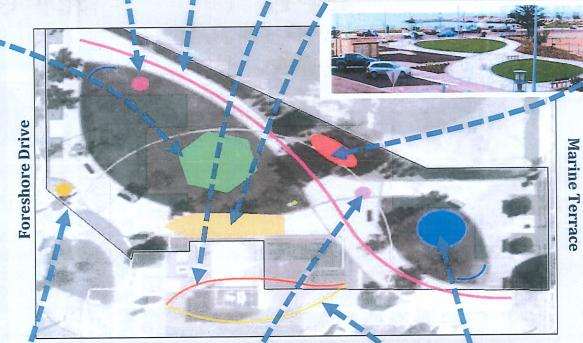
#### Element 10: Marquee Space

For displays and activities associated with maritime and public events (eg. cruise ship visits).

#### Element 11: Batavia Park Dedication Plaque



Element 12: Entry Statements/Signage



**Durlacher Street** 

# Element 7: A Memorial to Those Who Innocently Lost Their Lives

A contemplative space partially enclosed within a ribbed frame symbolising the *Batavia* and the sea, listing individually (named where known) those who innocently lost their lives in the wreck of the Batavia and its tragic aftermath and how they died.



# Leewijk 1727 Redi 1879 Radia 1879 Rayhil 1895 Windsor 1 Stanford Scanford Scanfo

# Element 6: Batavia Coast Shipwrecks - Shipwrecks Scroll -

Two metre high curved and retractable display panels telling the largely untold stories of other major Batavia Coast shipwrecks, with charts denoting their locations, and lists of other wrecks and casualties. Western Power has no objection to this proposal.

## Element 8: Wiebbe Hayes Statue + Soldiers Fort

Reconfigure the existing Wiebbe Hayes statue at a lower level within a replica of the soldiers' "fort" erected on West Wallabi Island in 1629, the oldest European-built structure in Australia.



# Element 3: A Perspective of Navigation – the Mariner's Astrolabe –

The refurbished astrolabe on its base of Batavia ballast bricks is now operable as a working navigational instrument.

Accompanying interpretive material tells about how early navigators found their way (mostly).



# Element 2: A Perspective of Space - the Discoverers' Globe -

The routes of the 'Discovers' of these shores engraved into a freely rotating ~3metre globe, illustrating the magnitude of these voyages halfway around the world, into the unknown. Accompanying interpretive panels will detail their discoveries and encounters with parts of the western coast of Australia, from Aboriginal settlement to the early 1800's.



Full development of Batavia Park by the early 2020's will place Geraldton in a position to lead and co-ordinate commemorations of the 300th anniversary of the **Batavia** wreck (2027) and the 400th anniversary of the **Batavia** wreck drawcards, such as is occurring with the Hartog celebrations in 2016.

2019: Element 1: A Perspective of Time – Pavement Timeline, and Element 4: A Perspective of Houtman – Houtman Tribute (31st July 2019 is the 400th anniversary of Frederick de Houtman's discovery of the Abrolhos Islands).

2018: Element 5: Overview of the Batavia Story – Batavia Woodcuts Scroll

**2017**: Element 6: **Batavia Coast Shipwrecks** – **Shipwrecks Scroll** (2017 is the 290<sup>th</sup> anniversary of the wreck of the ZEEWIJK).

**2016**: Element 2: **Perspective of Space – the Discoverers' Globe** (25<sup>th</sup> October 2016 is the 400th Anniversary of Dirk Hartog's landing – the first recorded history of a European landing in Western Australia).

2015: Element 3: Perspective of Navigation – the Mariner's Astrolabe

With significant maritime historical anniversaries approaching it is imperative that action begins immediately. The BCMHA proposes the following indicative development timeline:

Plan Timeline

Pesign development
Funding procurement
Construction
Installation
Celebration and promotion

Statement of purpose Research and establishment of its design parameters and brief

The addition of individual elements will be accomplished by a staged process comprising:

The intention is to progressively develop Batavia Park, ultimately resulting in a collective and sequenced narrative of the Batavia Coast's maritime history and heritage.

#### Plan Implementation

8: Be Financially Sustainable

7: Be More Environmentally Sustainable

6: Provide Equity and Accessibility

5: Promote Health and Well Being

4: Encourage Social Interaction

3: Provide Diversity

2: Be Multi-Functional and Adaptable

1: Be Meaningful to Place and Community

The plan for Batavia Park has been developed to principles and guidelines for the design of principles and guidelines for the design of

Design Principles

Special attention will be given to addressing the demand from local schools for stimulating locally relevant material to support their curriculum needs.

Each installation will be supported by appropriate electronic links to further information and relevant web-sites etc through mobile apps and other technologies that are or will become available.

12: Entry Statements/Signage

11: Batavia Park Dedication Plaque

10: Marquee Space

Footprint

9: Scaled-down Batavia Shipwreck

Fort

8: Wiebbe Hayes Statue + Soldiers

7: A Memorial to Those Who Innocently Lost Their Lives in the Wreck of the Batavia

6: Batavia Coast Shipwrecks -Shipwrecks Scroll

5: Overview of the Batavia Story -Batavia Woodcuts Scroll

> 4: A Perspective of Houtman – Houtman Tribute

3: A Perspective of Navigation – the Mariner's Astrolabe

2: A Perspective of Space – the Discoverers' Globe

1: A Perspective of Time – Pavement Timeline

to achieve the development vision.

#### Interpretative Elements

## BATAVIA PARK

#### DEVELOPMENT PLAN

Submitted by the Batavia Coast Maritime Heritage Association to the City of Greater Geraldton December 2015



On the 1<sup>st</sup> June 2013 'Batavia Park' was formally named and dedicated "to those who innocently lost their lives in the wreck of the Batavia and its tragic aftermath".

Batavia Coast Maritime Heritage Association

**GERALDTON - WESTERN AUSTRALIA** 

#### The Vision

The development of Batavia Park is central to defining and maintaining Geraldton's identity as the heart of the Batavia Coast, acknowledging our rich maritime history and claiming our preeminent place in Australia's European history.

The installations envisaged represent a carefully thought-out sequence of interpretive structures to complement the existing Wiebbe Hayes statue and to provide links to the WA Museum displays and maritime heritage sites elsewhere along the Batavia Coast.

The interpretive structures will help cultivate a 'sense of place' for the local community, adding to the appeal of Geraldton as a place to live. They will engage visitors in our maritime stories and history and become a 'must see' part of Geraldton as a tourist destination'.

The Park will provide a focal point and poignant place for commemorating historical events associated with the Batavia Coast's maritime history.

Its development will stimulate enquiry and research into the maritime history of the Batavia Coast within a broad context of maritime themes, of which the *Batavia* story is but one.

The creative, practical and organisational aspects of planning and construction will provide an opportunity for people – individually and collectively – to participate in the development of the Park and in so doing engender a sense of purposefulness, fulfilment and ownership as well as pride in their community and its heritage.



# How to support the Development Plan and its Implementation

Send us your Comments
Email: bcmha@westnet.com.au

Encourage your City of Greater Geraldton Councillors to adopt the Plan.

Become a BCMHA member and join in the creative, practical and organisational aspects of planning and construction.

Request a membership form by email: bcmha@westnet.com.au

Become a Corporate Sponsor Request details by email: bcmha@westnet.com.au

Contribute Generously to Our Fundraising Efforts

Request details by email: bcmha@westnet.com.au

Batavia Coast Maritime
Heritage Association Inc.
PO Box 2537 Geraldton WA 6531
Email: <a href="mailto:bcmha@westnet.com.au">bcmha@westnet.com.au</a>
Check our latest news and updates on <a href="mailto:Facebook">Facebook</a>



Aboriginal rock art including a representation of a ship at Walga Rock, Murchison region.



East: Walga Rock

Pearls



Fishing, Guano mining, Tourism



Wrecks



**Houtman Abrolhos Islands** 

183ALOD





Batavia marooning



Zuytdorp memorial Grey's expedition



Red Bluff as early landmark



Kalbarri

Port Gregory anchorage, pink lakes, aquaculture



Port Gregory

Co Forth

Shipwrecks walk



Memorial on Leander Point



Fishing boat harbour



Remains of old jetty



Port Denison

hinos od




# The Batavia Coast Maritime Heritage Trail is a Batavia Coast Maritime Heritage Association Project

# Batavia Coast Maritime Heritage Association Inc. PO Box 2537 Geraldton WA 6531 Email: bcmha@westnet.com.au Check our latest news and updates on Facebook

## The Batavia Coast Maritime Heritage Trail

Walk - Cycle - Drive



Discover the rich maritime history of our region, dating from the first settlers millennia ago, through the earliest days of European discovery and disaster, the colourful years of colonial settlement to today.

- 1. Aboriginal middens Bluff Point
- 2. Lighthouse Keepers Cottage
- 3. Batavia Marina
- 4. WA Museum Geraldton
- 5. Batavia Park
- 6. Champion Bay Foreshore
- 7. The Esplanade and Port
- 8. Fishing Boat Harbour
- 9. Point Moore Lighthouse
- 10. HMAS Sydney II Memorial

There can be few places in Australia that possess such a rich maritime history as the Batavia Coast.

Its shores, once extending tens of kilometres seaward to the edge of the continental shelf, have provided sustenance since the earliest human occupants of this land arrived 50,000 years or more ago.

It was inevitable, given the navigational limitations of early European voyagers, that this portion of the Australian coast and its offshore Houtman Abrolhos Islands would be among their first encounters, solving the 'Great South Land' puzzle but also resulting in some of the most remarkable stories of disaster and survival in maritime history.

When English miners and pastoralists came to these shores in the 1850s the sea provided the 'highway' to other settlements, and Geraldton's Champion Bay one of few protected anchorages, progressively developing to today's 'port city' status.

There are many other elements to our maritime heritage, from commerce to recreation, during wartime and peacetime. It is often observed that Geraldtonites are 'people of the sea', for in so many different ways it forms such a significant part of our identity and our daily lives.

Follow this trail around the shores of Champion Bay for a taste of what our rich maritime history is all about. Head further afield – north, south, east or west – to take in



This is just an initial image collection to help visualise the directions I would head in. It is by no means a design but hopefully illustrates some of the elements I think are relevant to the project.













