





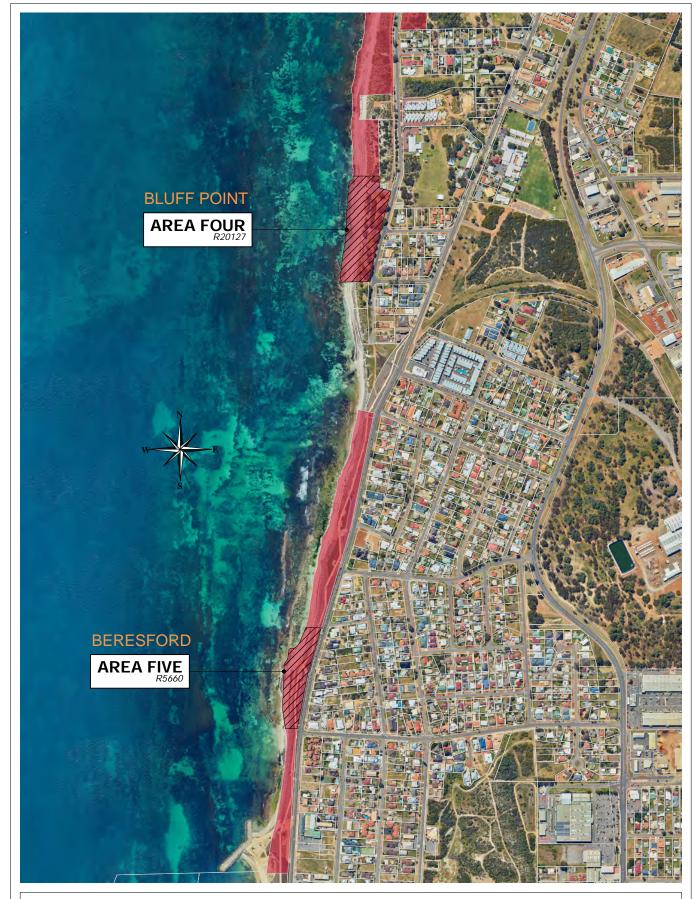
| Date | 24-Oct-19 |
|-------------|------------------------|
| Department | IS [Engineering - GIS] |
| Drawing No. | MAP 1 |
| Operator | RJT |
| Paper Size | A4 |
| | |







| Date | 24-Oct-19 |
|-------------|------------------------|
| Department | IS [Engineering - GIS] |
| Drawing No. | MAP 2 |
| Operator | RJT |
| Paper Size | A4 |
| | |







| Date | 24-Oct-19 |
|-------------|------------------------|
| Department | IS [Engineering - GIS] |
| Drawing No. | MAP 3 |
| Operator | RJT |
| Paper Size | A4 |
| | |

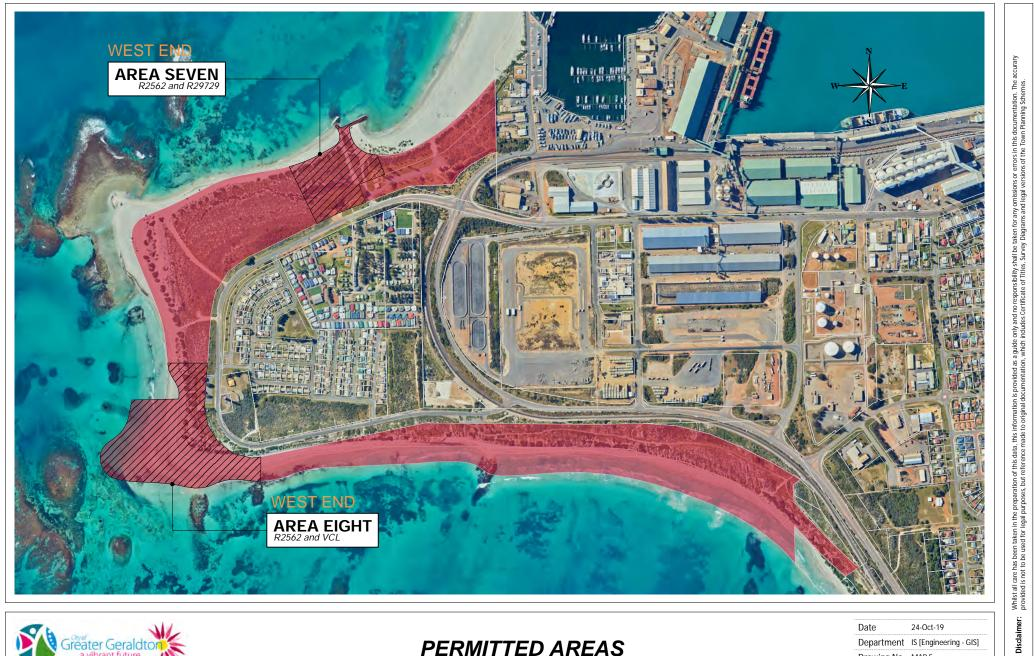




Map produced by the City of Greater Geraldton W: www.cgg.wa.gov.au E: council@cgg.wa.gov.au

PERMITTED AREAS Scale: 1:10,000

24-Oct-19 Date Department IS [Engineering - GIS] Drawing No. MAP 4 Operator RJT Paper Size A4





PERMITTED AREAS Scale: 1:10,000

24-Oct-19 Date Department IS [Engineering - GIS] Drawing No. MAP 5 Operator RJT Paper Size A4

Map produced by the City of Greater Geraldton W: www.cgg.wa.gov.au E: council@cgg.wa.gov.au







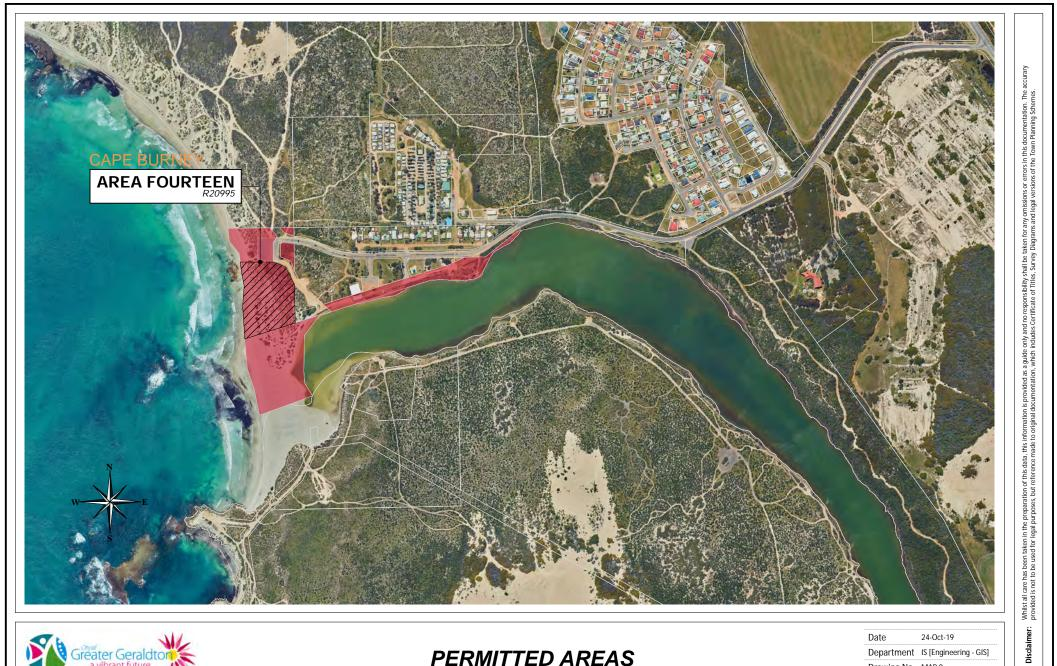
| Date | 24-Oct-19 |
|-------------|------------------------|
| Department | IS [Engineering - GIS] |
| Drawing No. | MAP 6 |
| Operator | RJT |
| Paper Size | A4 |
| | |







| Date | 24-Oct-19 |
|-------------|------------------------|
| Department | IS [Engineering - GIS] |
| Drawing No. | MAP 7 |
| Operator | RJT |
| Paper Size | A4 |
| | |





Map produced by the City of Greater Geraldton W: www.cgg.wa.gov.au E: council@cgg.wa.gov.au

PERMITTED AREAS Scale: 1:10,000

Attachment: ITEM 6

24-Oct-19 Date Department IS [Engineering - GIS] Drawing No. MAP 8 Operator RJT Paper Size A4

