GERALDTON FORESHORE

LOT DETAILS

Reserve No: R50100

Lot Details: Lots 506 & 511

Address: Foreshore Drive, Geraldton

Vesting: City of Greater Geraldton

Purpose: Foreshore Reserve

Lots Details: Lots 402 & 403

Address: Marine Terrace, Geraldton

Ownership: City of Greater Geraldton

LEGEND

Cadastral Boundaries

Park Boundary

GENERAL INFORMATION

Grass Area: Various Areas (Retic)

Facilities: Accessible Toilets, BBQ's,

Beach Showers, Drink


Fountains, Picnic Settings,

Picnic Shelters & Playground Equipment (including Fitness)

DISCLAIMER:

Whilst all care has been taken in the preparation of this data, this information is provided as a guide only and no responsibility shall be taken for any omissions or errors in this documentation. The accuracy provided is not to be used for legal purposes, but reference made to orginial documentation, which includes Certificate of Titles, Survey Diagrams and legeal versions of the Town Planning Schemes.







PO Box 101 Geraldton WA 6531

Geraldton Civic Centre T 08 9956 0000 F 08 9956 6674


Mullewa District Office T 08 9956 6643 F 08 9961 1206

E council@cgg.wa.gov.au W www.cgg.wa.gov.au

DESIGNED:		DATE:					PAPER SIZE:		А3			
DRAWN:	RJ THORP	DATE:	AUG-2015	CGG PARKS AND OVALS		CGG PARKS AND OVALS						
CHECKED:		DATE:		PROJECT TITLE:	-	BY:	NA					
APPROVED BY:		DATE:			• • •		Equipment and Faci		DATE SURVEYED:		NA	
	DEPARTMENT						DATUM:	Н	NA			
INFRASTRUCTURE SERVICES		וחר	DRAWING TITLE:	GERALDTON FORESHORE		DATOW.	V	NA				
		JKE					1:3750					
		FILE LOC:	D-15-50874 (TRIM Reference)	DRAWING No: PO153-1	REVISION NUMBER:			1				



Whilst all care has been taken in the preparation of this data, this information is provided as a guide only and no responsibility shall be taken for any omissions or errors in this documentation. The accuracy provided is not to be used for legal purposes, but reference made to orginial documentation, which includes Certificate of Titles, Survey Diagrams and legeal versions of the Town Planning Schemes.





PO Box 101 Geraldton WA 6531 Geraldton Civic Centre T 08 9956 0000 F 08 9956 6674 Mullewa District Office T 08 9956 6643 F 08 9961 1206 E council@cgg.wa.gov.au W www.cgg.wa.gov.au

DESIGNED:		DATE:		
DRAWN:	RJ THORP	DATE:	AUG-2015	
CHECKED:		DATE:		PROJEC TITLE:
APPROVED 3Y:		DATE:		

DEPARTMENT

DRAWING TITLE:

FILE LOC:

INFRASTRUCTURE SERVICES

CGG PARKS AND OVALS Equipment and Facilities

GERALDTON FORESHORE Champion Beach (A) & Grassed Areas

D-15-50874 [TRIM Reference]

DRAWING No:

PO153-2

SURVEYED BY: DATE SURVEYED: DATUM: SCALE: 1:1500 REVISION NUMBER:

A3

NA

PAPER SIZE:



DISCLAIMER:

Whilst all care has been taken in the preparation of this data, this information is provided as a guide only and no responsibility shall be taken for any omissions or errors in this documentation. The accuracy provided is not to be used for legal purposes, but reference made to orginial documentation, which includes Certificate of Titles, Survey Diagrams and legeal versions of the Town Planning Schemes.

						Γ
ITS						
AMENDMENTS						
JEN E						
A)
	1.	AUG-15	PREPARE BASE MAP	RT		J `
	No.	DATE	DESCRIPTION	BY	APPR.	L

J.A	Cityof	1
	Gréater Geraldton a vibrant future	1
		1.

PO Box 101 Geraldton WA 6531 Geraldton Civic Centre T 08 9956 0000 F 08 9956 6674 Mullewa District Office T 08 9956 6643 F 08 9961 1206 E council@cgg.wa.gov.au W www.cgg.wa.gov.au

ESIGNED:		DATE:		
RAWN:	RJ THORP	DATE:	AUG-2015	
HECKED:		DATE:		PROJECT
PPROVED 1:		DATE:		

DRAWING TITLE:

FILE LOC:

DEPARTMENT

INFRAST	ΓRU	JCTI	URE
SER	RVIC	CES	

CGG PARKS AND OVALS Equipment and Facilities

	FORESHORE Childrens Playgrounds
D-15-50874 [TRIM Reference]	DRAWING No:

	DATUM:
ds	SCALE:
3-3	REVISION NUMBER:

PAPER SIZE:

SURVEYED BY:

DATE SURVEYED:

A3

NA

1:1500

PO153-3



Whilst all care has been taken in the preparation of this data, this information is provided as a guide only and no responsibility shall be taken for any omissions or errors in this documentation. The accuracy provided is not to be used for legal purposes, but reference made to orginial documentation, which includes Certificate of Titles, Survey Diagrams and legeal versions of the Town Planning Schemes.

						ı
ဖွ						
뉟						
ME						l
						l
AMENDMENTS						L
₹						Ľ
	1.	AUG-15	PREPARE BASE MAP	RT	-	
	No.	DATE	DESCRIPTION	BY	APPR.	l

The court	W
Greater Ge a vibrant fu	raldtori uture

PO Box 101 Geraldton WA 6531 Geraldton Civic Centre T 08 9956 0000 F 08 9956 6674 Mullewa District Office T 08 9956 6643 F 08 9961 1206 E council@cgg.wa.gov.au W www.cgg.wa.gov.au

ESIGNED:		DATE:		
RAWN:	RJ THORP	DATE:	AUG-2015	
HECKED:		DATE:		PROJE(
PPROVED Y:		DATE:		

DRAWING TITLE:

FILE LOC:

DEPARTMENT

INFRASTRUCTURE SERVICES

CGG PARKS AND OVALS Equipment and Facilities

GERALDTON FORESHORE Town Beach & John Forrest Park DRAWING No:

D-15-50874 [TRIM Reference]

DATUM: SCALE: REVISION NUMBER:

PAPER SIZE:

SURVEYED BY:

DATE SURVEYED:

A3

NA

NA

1:1500

PO153-4



Whilst all care has been taken in the preparation of this data, this information is provided as a guide only and no responsibility shall be taken for any omissions or errors in this documentation. The accuracy provided is not to be used for legal purposes, but reference made to orginial documentation, which includes Certificate of Titles, Survey Diagrams and legeal versions of the Town Planning Schemes.

						Γ
						l
ပ္ပ						
AMENDMENTS						
闄						
밀						
ME]
⋖						
	1.	AUG-15	PREPARE BASE MAP	RT		
	No.	DATE	DESCRIPTION	BY	APPR.	L
			·			

PO Box 101 Geraldton WA 6531 Geraldton Civic Centre T 08 9956 0000 F 08 9956 6674 Mullewa District Office T 08 9956 6643 F 08 9961 1206 E council@cgg.wa.gov.au W www.cgg.wa.gov.au

NIE	TITLE:				
	DRAWING				
PPROVED Y:		DATE:			
HECKED:		DATE:		PROJECT TITLE:	<u> </u>
RAWN:	RJ THORP	DATE:	AUG-2015		C
ESIGNED:		DATE:			

FILE LOC:

INFRASTRUCTURE SERVICES

CGG PARKS AND OVALS
Familians and anal Familities

Equipment and Facilities

GERALDTON FORESHORE The Esplanade & Stow Gardens DRAWING No: D-15-50874 [TRIM Reference] PO153-5 NUMBER:

<u>S</u>	SURVEYED BY:	NA			
	DATE SURVEYED:		NA		
	DATUM:	Н	NA		
		٧	NA		
	SCALE:	1:1500			
) E	REVISION				

АЗ

PAPER SIZE:

GERALDTON FORESHORE

FORESHORE NAMES

- Grass Area 1
- 2. Champion Beach 'A'
- 3. Grass Area 2
- Grass Area 3 [North of Dome]
- Grass Area 4 [South of Dome] 5.
- Champion Beach 'B' 6.
- 7. Children's Playgrounds
- 8. John Forrest Park
- 9. Youth Precinct
- Town Beach 10.
- 11. **Stow Gardens**
- 12. Francis Street Carpark
- Town Beach Boat Ramp 13.
- 14. The Esplanade
- Seal Rocks 15.

LEGEND





Cadastral Boundaries

Park Boundary

DISCLAIMER:

Whilst all care has been taken in the preparation of this data, this information is provided as a guide only and no responsibility shall be taken for any omissions or errors in this documentation. The accuracy provided is not to be used for legal purposes, but reference made to orginial documentation, which includes Certificate of Titles, Survey Diagrams and legeal versions of the Town Planning Schemes.







PO Box 101 Geraldton WA 6531 Geraldton Civic Centre T 08 9956 0000 F 08 9956 6674 Mullewa District Office T 08 9956 6643 F 08 9961 1206 E council@cgg.wa.gov.au W www.cgg.wa.gov.au

ESIGNED:		DATE:					
RAWN:	RJT	DATE:	AUG-2015		CGG PARKS	AND OVALS	
HECKED:		DATE:		PROJECT TITLE:			
PPROVED Y:		DATE:			Equipment and Facilities		
NFRASTRUCTURE SERVICES			DRAWING TITLE:	GERALDTON FORESHORE Names for Specific Areas			
			FILE LOC:	D-15-50874 [TRIM Reference]	DRAWING No:		

PAPER SIZE:

SURVEYED BY:

DATE SURVEYED:

DATUM:

SCALE:

REVISION NUMBER:

PO153-6

АЗ

NA

1:3750